EM SIRENS

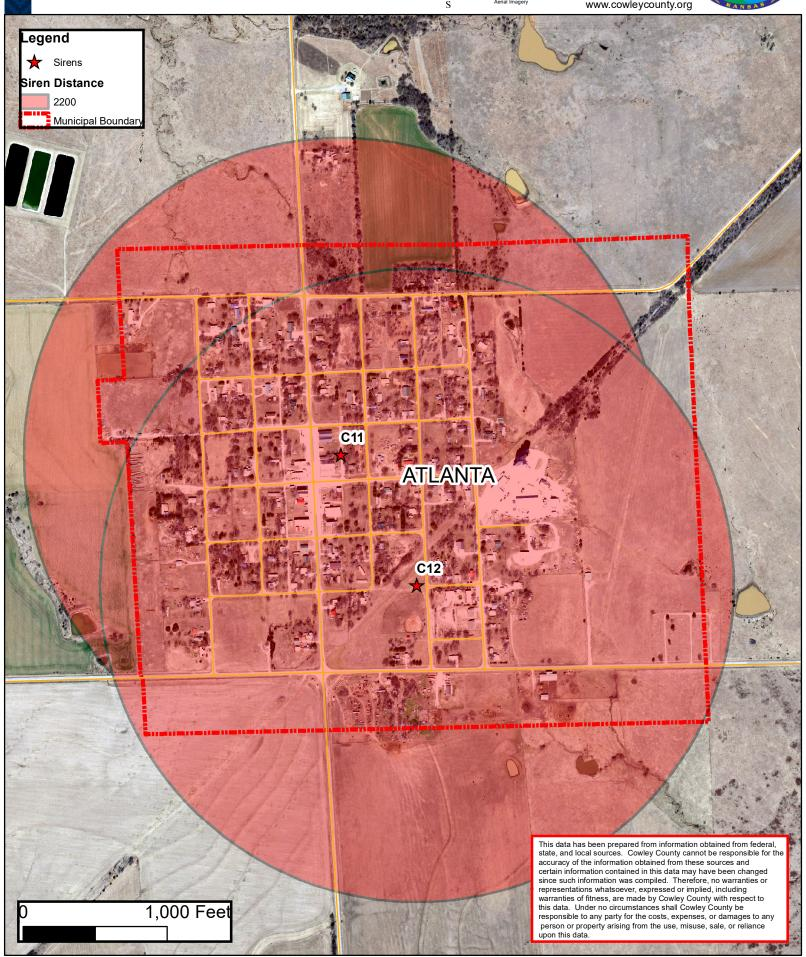
Atlanta

COWLEY COUNTY



COWLEY COUNTY
COWLEY COUNTY
Map produced on 3/12/2021
2018 Counly Acquired
Aerial Imagery





EM SIRENS

Burden

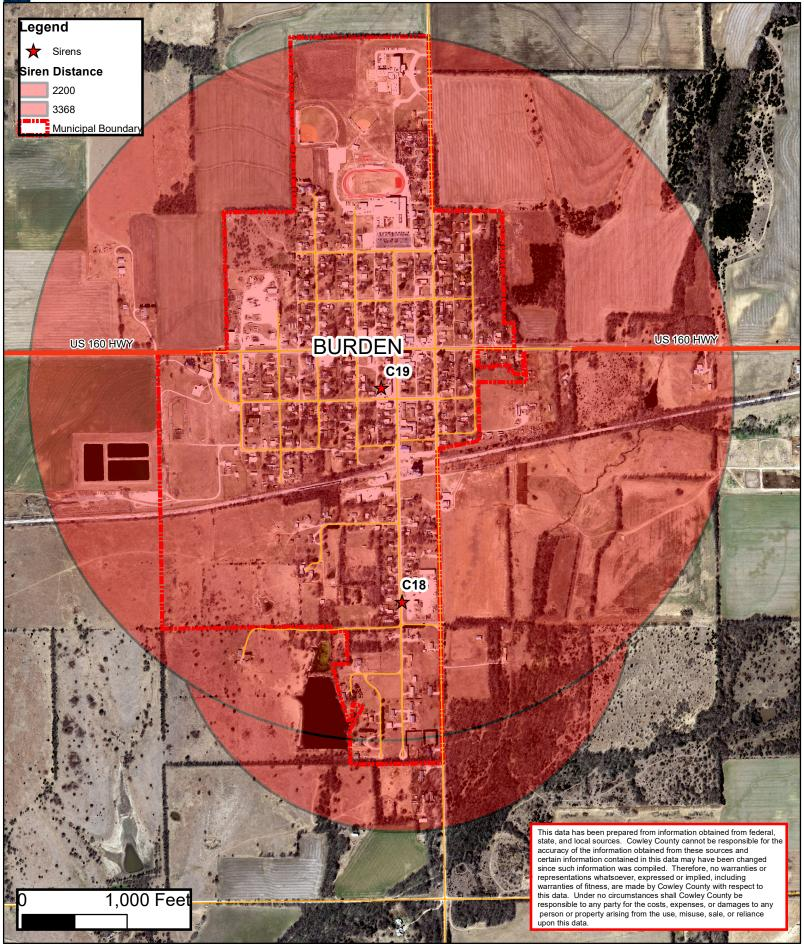
COWLEY COUNTY =

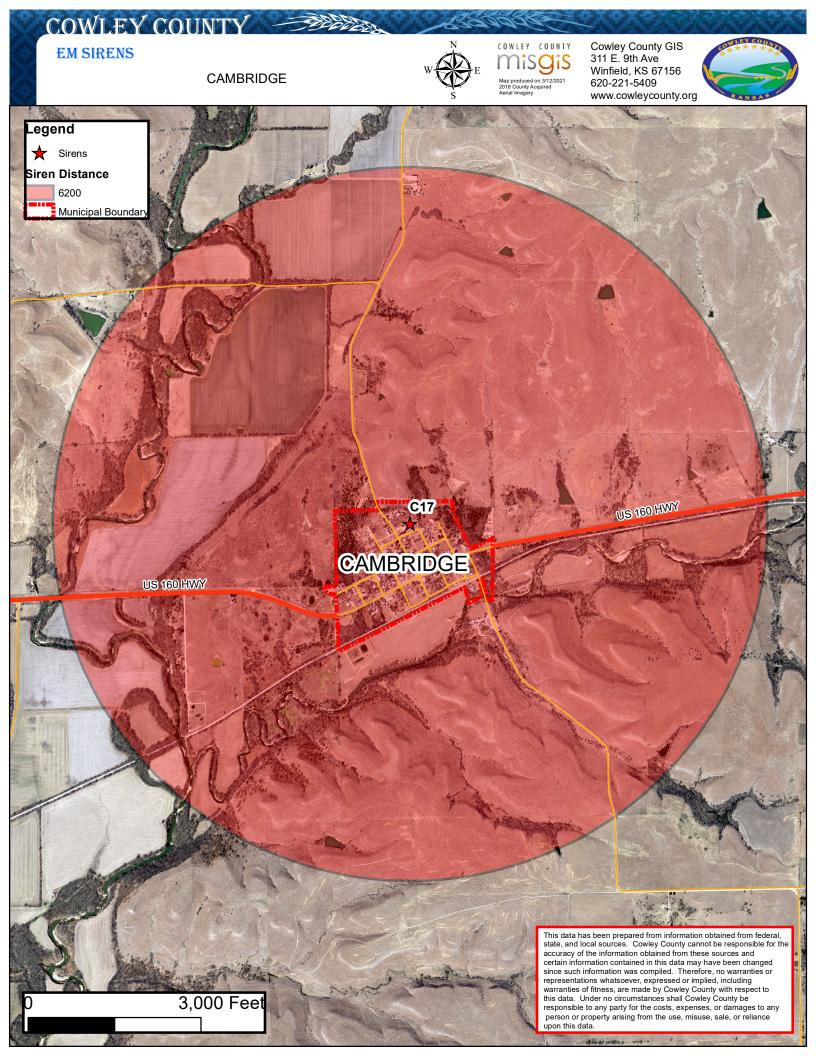


COWLEY COUNTY

Map produced on 3/12/2021
2018 County Acquired
Aetial Imagery



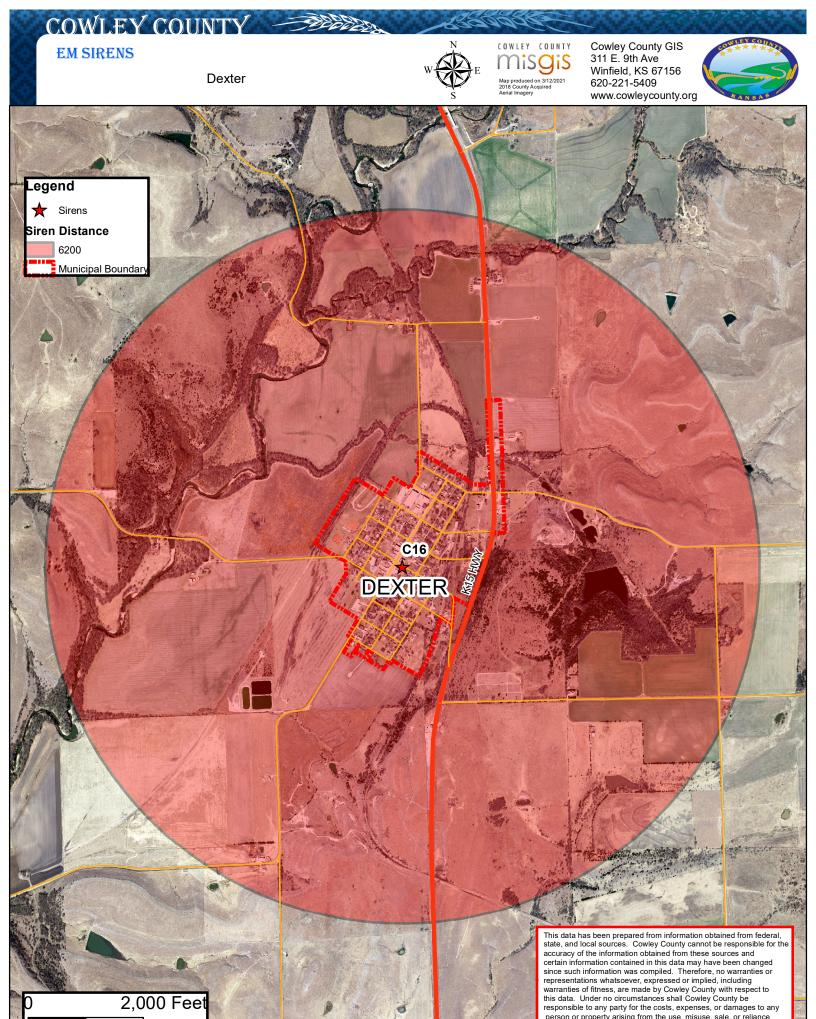




COWLEY COUNTY Cowley County GIS 311 E. 9th Ave **EM SIRENS** Winfield, KS 67156 Parkerfield 620-221-5409 www.cowleycounty.org egend \chi Sirens Siren Distance 1575 3325 4500 6200 Municipal Boundary US 166 HWY ARKANSAS CITY **PARKERFIELD** ARKANSAS **C27** CITY ARKANSAS CITY A14 This data has been prepared from information obtained from federal, state, and local sources. Cowley County cannot be responsible for the accuracy of the information obtained from these sources and certain information contained in this data may have been changed certain information contained in this data may have been changed since such information was compiled. Therefore, no warranties or representations whatsoever, expressed or implied, including warranties of fitness, are made by Cowley County with respect to this data. Under no circumstances shall Cowley County be responsible to any party for the costs, expenses, or damages to any

person or property arising from the use, misuse, sale, or reliance

2,000 Feet



person or property arising from the use, misuse, sale, or reliance upon this data.

2,000 Feet



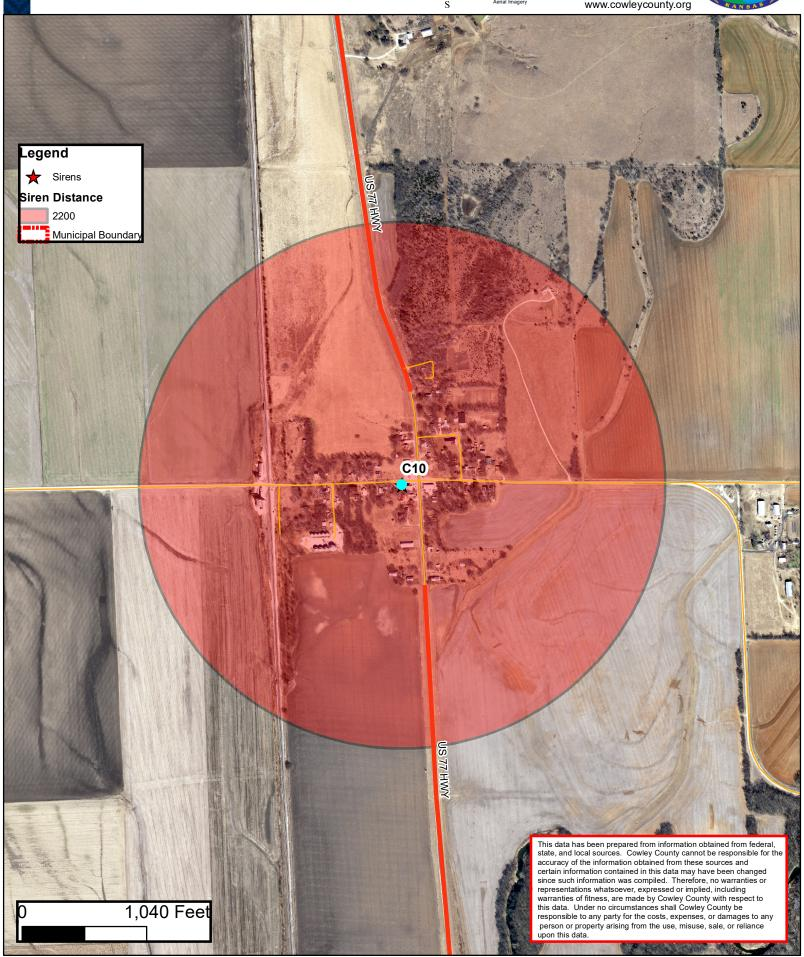
Rock



COWLEY COUNTY

Map produced on 3/12/2021
2018 County Acquired
Aerial Imagery





EM SIRENS

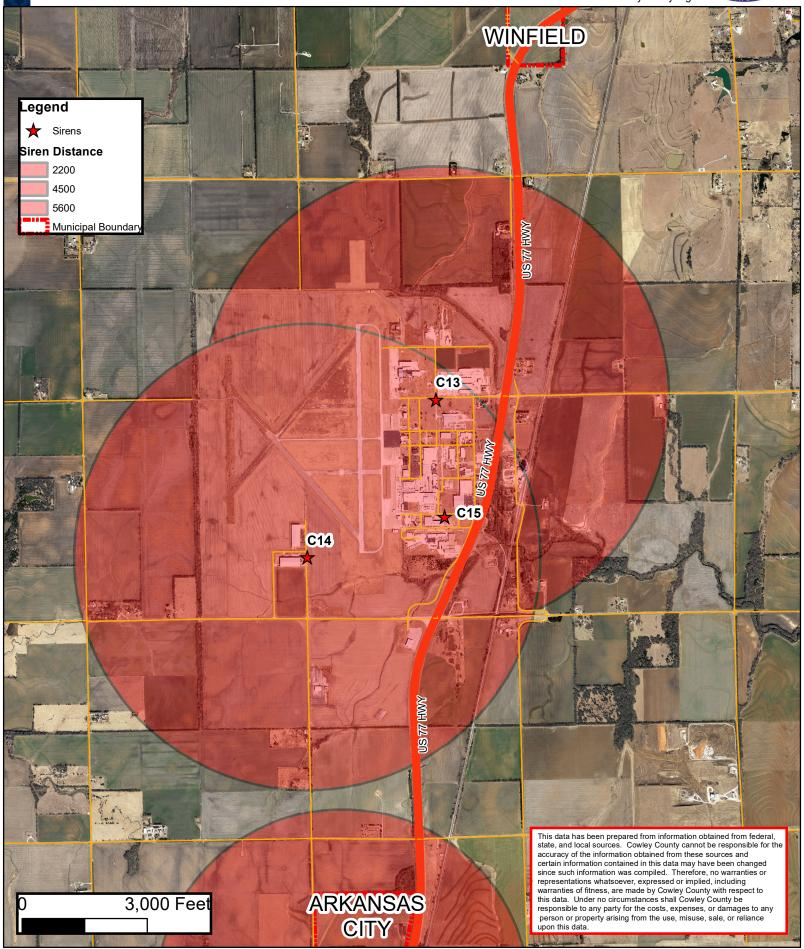
Strother Field



COWLEY COUNTY

Map produced on 3/12/2021
2018 County Acquired
Aerial Imagery





COWLEY COUNTY - 308822 COWLEY COUNTY Cowley County GIS 311 E. 9th Ave Winfield, KS 67156 620-221-5409 **EM SIRENS** Udall www.cowleycounty.org Legend 🗙 Sirens Siren Distance 6200 Municipal Boundary UDALL K55 HWY UDALL C20 This data has been prepared from information obtained from federal, state, and local sources. Cowley County cannot be responsible for the accuracy of the information obtained from these sources and certain information contained in this data may have been changed since such information was compiled. Therefore, no warranties or representations whatsoever, expressed or implied, including warranties of fitness, are made by Cowley County with respect to this data. Under no circumstances shall Cowley County be responsible to any party for the costs, expenses, or damages to any person or property arising from the use, misuse, sale, or reliance 3,000 Feet person or property arising from the use, misuse, sale, or reliance upon this data.

